

- SMACKER event: Demand responsive transport in low population density areas Webinar | 10 November 2020
- The Ravenna experience
- SMACKER | Ravenna Municipality | Nicola Scanferla RER's SQPM member

## TERRITORIAL INFORMATION









Alfonsine

Ravenna



#### TERRITORIAL INFORMATION



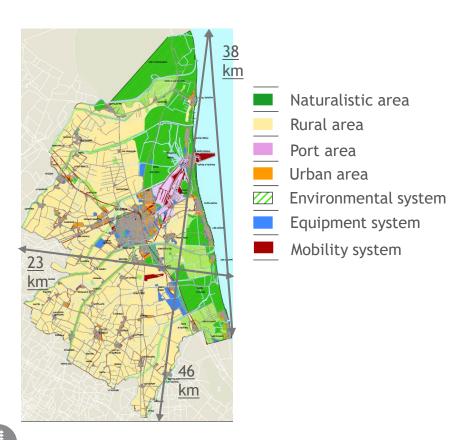
# THE MUNICIPALITY OF RAVENNA IS A VERY LARGE TERRITORY: THE SECOND IN ITALY AFTER ROME

#### THE PORT OF THE EMILIA ROMAGNA REGION



#### TERRITORIAL INFORMATION



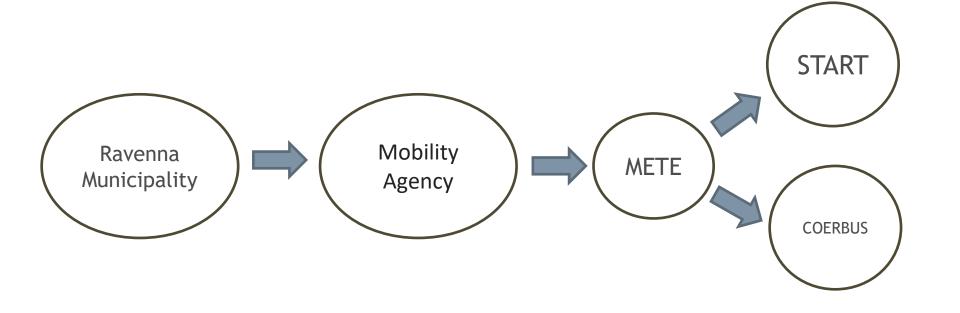


- EXTENSION: 652,22 SQ.KM
- 38 KM OF COASTLINE
- POPULATION: 160.000 INHAB.
- AVERAGE INHAB/KM2: 244
- 1 CHIEF TOWN AND 64 SMALL
  CENTERS IN THE MUNICIPAL
  TERRITORY
- ROAD NETWORK: 1.620 KM



## LPT MANAGEMENT FRAMEWORK







# **MOBILITY PLANNING**



# Sustainable Urban Mobility Plan







#### PARTICIPATION AND INVOLVEMENT



IN THE SPRING OF 2018 FIRST MEETINGS WITH CITIZENS' REPRESENTATIVES







#### LPT: DATA ANALYSIS




CHECK OF LINES AND ROUTES

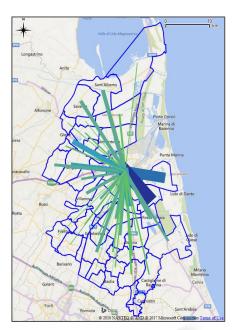
CHECK OF CARRIED PASSENGERS

CHECK OF THE PEAK AND SOFT HOURS







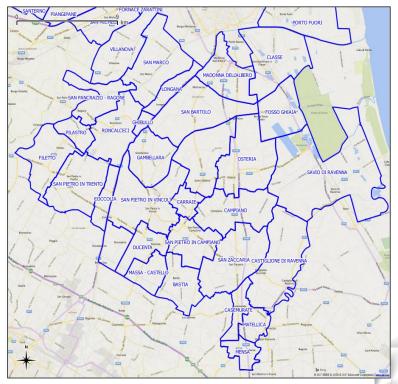




#### RESULTS OF THE SURVEY



- San Pietro in Vincoli centroid;
- a very large analyzed territory;
- a poorly hierarchical road network;
- a LPT service provided almost exclusively at peak times
- a LPT service provided only for a few categories of citizens;
- the LPT service only passes along the main roads;
- many people could not move between nearby places;
- the main services could not be reached with LPT;



## LACK OF RELATIONSHIPS



house of health Market



people who usually need to be accompanied (like older people) this happens especially in the central hours of the morning;

sport centers, libraries essential places of social life and cultural heritage of the territory (link with the city of Ravenna)

mostly boys, this happens especially in the central hours of the afternoon;





# **TARGETS**





TO SERVE EXCLUDED CATEGORIES

- COVER SOFT TIMETABLES
- IMPROVE THE RELATIONSHIP BETWEEN O / D

IMPROVE TERRITORY COVERAGE







#### **STRATEGY**



#### **CONTROL SOFTWARE**

SERVICE WITH LESS CONSTRAINTS

**USE ALL POSSIBLE BUS STOPS** 



**EFFECTIVE COMMUNICATION** 





# **ACTIONS**



 MARKET RESEARCH FOR THE IDENTIFICATION OF THE SOFTWARE

PART OF THE TERRITORY CONCERNED BY THE SERVICE

CALCULATION OF THE ECONOMIC RESOURCES TO BE USED

 ADMINISTRATIVE ACTIVITIES FOR THE APPROVAL AND START OF THE PROJECT



#### RESULTS OF THE MARKET RESEARCH



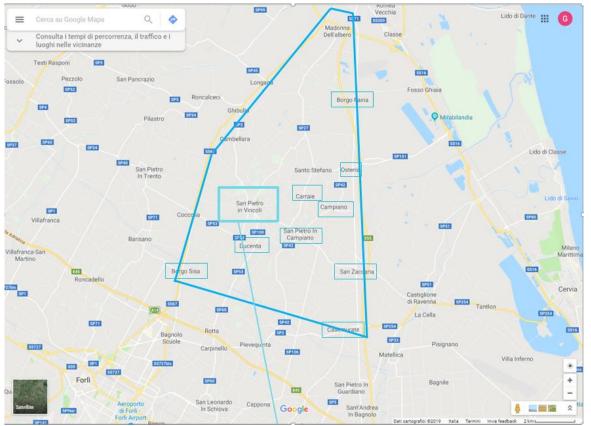






#### DEFINITION OF THE PART OF THE TERRITORY





List of connected locations SouthRavenna sud (only 3 BUS STOPS: CMP, Ospedale/PS, Public Offices building)

Village close to Ravenna

- Madonna dell'Albero
- Borgo Faina
- Longana
- San Bartolo
- Ghibullo
- Gambellara
- Santo Stefano
- Osteria
- Carraie
- San Pietro in Vincoli
- Coccolia
- Ducenta
- · San Pietro in Campiano
- Campiano
- San Zaccaria
- Borgo Sisa
- Casemurate



#### CALCOLO DELLE RISORSE ECONOMICHE



#### Means involved:

n ° 2 vehicles during the winter period (9 seats or 18 seats, to be evaluated during the exercise)

1 vehicle during the summer period; (9 seats or 18 seats to be evaluated during the exercise)

Tablet in the driver's seat for viewing the optimized route identified by the app;

	weekly service	N° bus	Timetable	
			Morning	Afternoon
Winter time	5	2	9:00 am - 12:00 am	2:30 pm - 6:00 pm
Summer time	5	1	9:00 am - 12:00 am	2:30 pm - 6:00 pm



#### **COMMUNICATION ACTIVITIES**










#### **COMMUNICATION ACTIVITIES**







#### START OF THE SERVICE



September 28, 2020

#### First results

- time of service available is too short
- indicator not reliable







# Thanks for your attention

Nicola Scanferla Manager of the Mobility Planning Office Ravenna Municipality nscanferla@comune.ra.it



